
















#### **Environmental Lab - I**







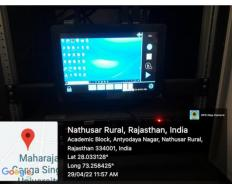




Nigeria

Ango

null



29/04/22 11:11 AM

CO OPS Map



Nathusar Rural, Rajasthan, India Academic Block, Antyodaya Nagar, Nathusar Rural, Rajasthan 334001, India 29/04/22 11:29 AM

GPS Map Camer

Nathusar Rural, Rajasthan, India Academic Block, Antyodaya Nagar, Nathusa Rural, Rajasthan 334001, India Lat 28.033119° Long 73.258867° 29/04/22 11:47 AM Maharaja Googla Singl

**Smart Classroom 2** 



29/04/22 11:56 AM



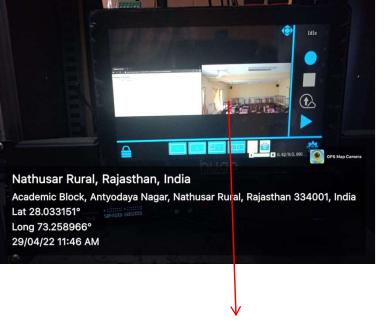


Googiga Sing



#### **Smart Laboratory**





**Streaming Device** 



Cyber Security Lab with dedicated Server, UTM, NAS Installed with up-to-date Skivert Cyberrrange – a Real time emulation platform for real-time experience of Cyberworld. We have subscription for following modules-

- 1. Ethical Hacking
- 2. Information Security
- 3. DevSecOps




Nathusar Rural, Rajasthan, India Academic Block, Antyodaya Nagar, Nathusar Rural, Rajasthan 334001, India Lat 28.033237° Long 73.25857° 29/04/22 02:00 PM










Nigeria

Ango

null



29/04/22 11:11 AM

CO OPS Map




Nathusar Rural, Rajasthan, India Academic Block, Antyodaya Nagar, Nathusar Rural, Rajasthan 334001, India 29/04/22 11:29 AM

GPS Map Camer


Nathusar Rural, Rajasthan, India Academic Block, Antyodaya Nagar, Nathusa Rural, Rajasthan 334001, India Lat 28.033119° Long 73.258867° 29/04/22 11:47 AM Maharaja Googla Singl

**Smart Classroom 2** 

### GPRS STATION MGS UNIVERSITY, BIKANER



Air and Climate Monitoring Equipments Department of Environmental Science MGS University, Bikaner





29/04/22 11:56 AM






Googiga Sing




#### **Smart Laboratory**

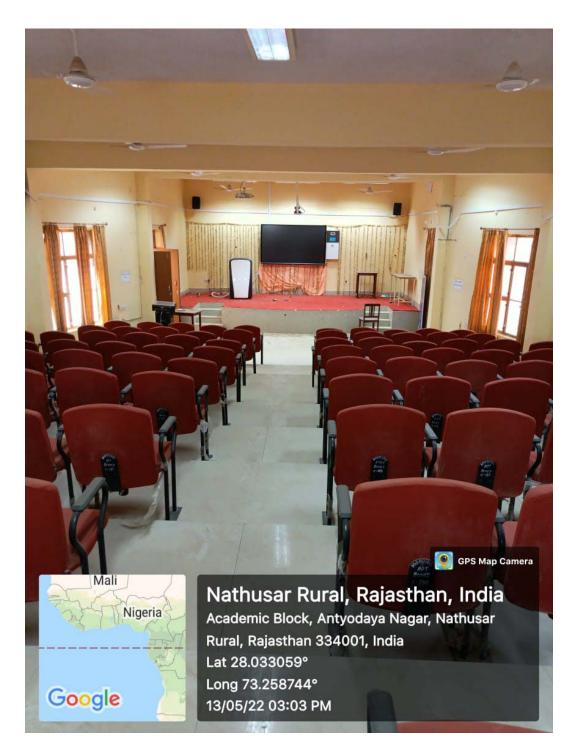





**Streaming Device** 



# Theatre MGS University, Bikaner



# VIVEKANANDA ART GALLERY



## Moot Court School of Law, MGS University, Bikaner





Nathusar Rural, Rajasthan, India Academic Block, Antyodaya Nagar, Nathusar Rural, Rajasthan 334001, India Lat 28.033181° Long 73.258609° 13/05/22 02:58 PM